



Shom operational regional ocean forecasting system

S. Louazel, S. Casitas, S. Corréard, Y. Ferret, V. Quilfen, G. Voineson

9th EuroGOOS Conference 3-5 May 2021

Why a regional oceanographic forecasting system?

Shom must provide the **Ministry of Armed Forces** with 3D oceanographic forecasts.

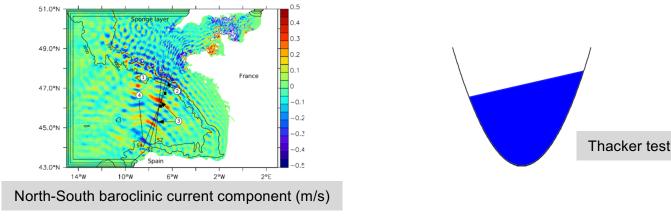
- CMEMS forecasts are used for global needs,
- Shom develops its own regional models over the French Navy areas of interest.

The goal is also to meet the maritime civil stakeholders' requirements.

Shom HYCOM code

Operational regional models are based on the HY community code optimized by Shom for :

Tidal modeling: barotropic and internal tide, wetting and drying

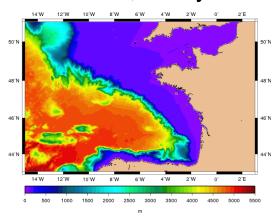


- Mesh refinement (not operational yet): nested grids / curvilinear grids
- Wave coupling (not used in 3D operational models) with Wavewatch III ® code via OASIS coupler

Operational models

Bay of Biscay model

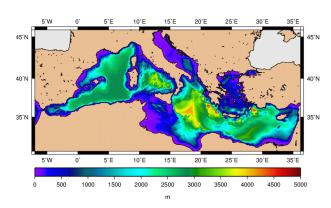
~1.8 km, 40 layers



- · Thermal fronts.
- Tide and internal tide,
- · Eddies dynamics,
- · Slope currents,
- River plumes, ...

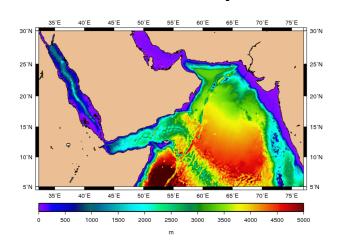
Mediterranean model

~1.8 km , 32 layers



- Mediterranean northern current,
- Deep convection,
- · Eddies dynamics,
- · River plumes, ...

North-western Indian model ~5 km, 40 layers



- · Eddies dynamics,
- Density currents, ...

The system is run daily from D-1 to D+5.

Real time defence products

French Navy requirements are driven by different missions

- Deterrence,
- Task force projection,
- Unit projection,
- Intelligence and sea policy regulation.

Munic Ration

related to different warfare domain

- Anti-submarine warfare,
- Amphibious warfare,
- · Mine warfare.

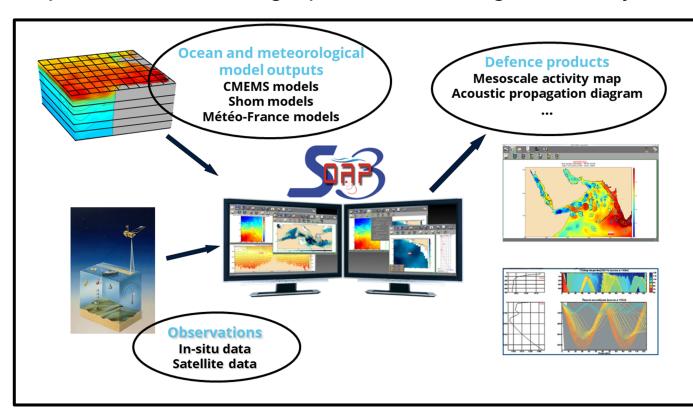






Real time defence products

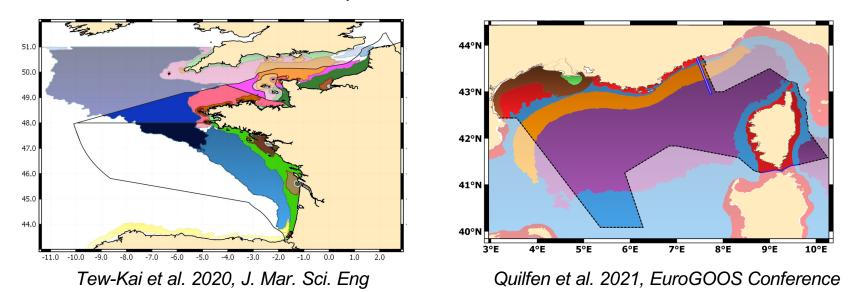
Operational Oceanographic Forecasting and Analysis System (SOAP)



- Raw products,
 - current, temperature, salinity maps
 - profiles
- Derived products
 - mixed layer depth
 - minimum celerity depth
 - geometric acoustical products
- Analyzed products
 - mesoscale activity map
 - thermal front analysis
 - oceanic and acoustic reports

Specific civil uses – examples of government policy support

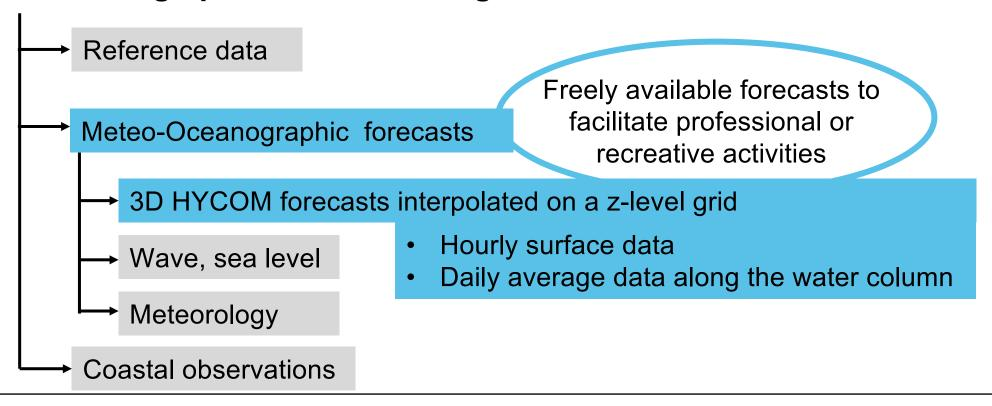
• **MSFD framework**: regional models outputs are used in order to generate the French Exclusive Economic Zone's seascapes.



• **Drift studies and projects**: collaboration with Météo-France, IRSN (French public expert in nuclear and radiological risks), Cedre (expert in accidental water pollution), the French maritime authorities...

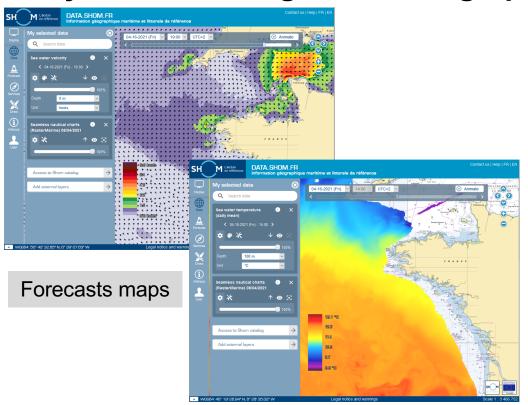
Civil uses – data.shom.fr web portal

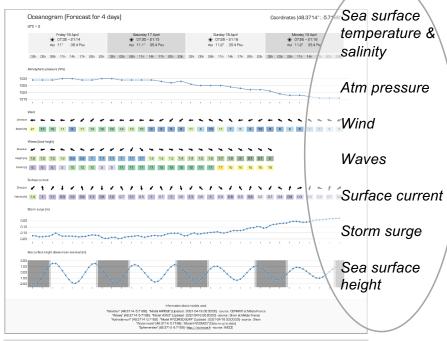
DATA.SHOM.FR provides access to Shom data and in particular to Shom 3D oceanographic forecasts along the French coasts.



Civil uses – data.shom.fr web portal

2 ways of visualizing 3D oceanographic forecasts





Oceanogram with all the available forecasts at the point of interest

+ manual or automatic download of NetCDF files since 2016

Civil uses – data.shom.fr web portal

For more information:

- data.support@shom.fr
- Youtube Shom tutorials

Analysing oceanographic forecasts
https://www.youtube.com/watch?v=rpTCmz2cf0E

Generating oceanograms

https://www.youtube.com/watch?v=h 83AQKSiX8

Downloading forecast files

https://www.youtube.com/watch?v=NCZJVsKF-6s

